

**CIVIL AVIATION DIRECTIVE – 15** 

# AERONAUTICAL INFORMATION SERVICES

AIS

CIVIL AVIATION AUTHORITY OF MALAYSIA





## Introduction

In exercise of the powers conferred by Section 24O of the Civil Aviation Act 1969 [*Act 3*], the Chief Executive Officer makes these Civil Aviation Directives 15 – Aeronautical Information Services (CAD 15 - AIS), pursuant to Regulation 76 of the Malaysian Civil Aviation Regulations (MCAR) 2016.

This CAD contains the standards, requirements and procedures pertaining to the provision of Air Traffic Services. The standards and requirements in this Directive are based mainly on standards and recommended practices (SARPs) stipulated in International Civil Aviation Organisation (ICAO) Annex 15 to the Chicago Convention – Aeronautical Information Services.

This Civil Aviation Directives 15 – Aeronautical Information Services (CAD 15 – AIS) is published by the Chief Executive Officer under Section 24O of the Civil Aviation Act 1969 [Act 3] and come into operation on 1 May 2021.

## Non-compliance with this CAD

Any person who contravenes any provision in this CAD commits an offence and shall on conviction be liable to the punishments under Section 24O (2) of the Civil Aviation Act 1969 [*Act 3*] and/or under Malaysia Civil Aviation Regulation 2016.



(Captain Chester Voo Chee Soon)
Chief Executive Officer
Civil Aviation Authority of Malaysia



# **Civil Aviation Directive components and Editorial practices**

This Civil Aviation Directive is made up of the following components and are defined as follows:

**Standards:** Usually preceded by words such as "shall" or "must", are any specification for physical characteristics, configuration, performance, personnel or procedure, where uniform application is necessary for the safety or regularity of air navigation and to which Operators must conform. In the event of impossibility of compliance, notification to the CAAM is compulsory.

**Recommended Practices:** Usually preceded by the words such as "should" or "may", are any specification for physical characteristics, configuration, performance, personnel or procedure, where the uniform application is desirable in the interest of safety, regularity or efficiency of air navigation, and to which Operators will endeavour to conform.

**Appendices:** Material grouped separately for convenience but forms part of the Standards and Recommended Practices stipulated by the CAAM.

**Definitions:** Terms used in the Standards and Recommended Practices which are not self-explanatory in that they do not have accepted dictionary meanings. A definition does not have an independent status but is an essential part of each Standard and Recommended Practice in which the term is used, since a change in the meaning of the term would affect the specification.

**Tables and Figures:** These add to or illustrate a Standard or Recommended Practice and which are referred to therein, form part of the associated Standard or Recommended Practice and have the same status.

**Notes:** Included in the text, where appropriate, Notes give factual information or references bearing on the Standards or Recommended Practices in question but not constituting part of the Standards or Recommended Practices;

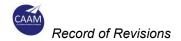
**Attachments:** Material supplementary to the Standards and Recommended Practices or included as a guide to their application.

It is to be noted that some Standards in this Civil Aviation Directive incorporates, by reference, other specifications having the status of Recommended Practices. In such cases, the text of the Recommended Practice becomes part of the Standard.

The units of measurement used in this CAD are in accordance with the International System of Units (SI) as specified in CAD 5. Where CAD 5 permits the use of non-SI alternative units, these are shown in parentheses following the basic units. Where two sets of units are quoted it must not be assumed that the pairs of values are equal and interchangeable. It may, however, be inferred that an equivalent level of safety is achieved when either set of units is used exclusively.

Any reference to a portion of this CAD, which is identified by a number and/or title, includes all subdivisions of that portion.

Throughout this Civil Aviation Directive, the use of the male gender should be understood to include male and female persons..



# **Record of revisions**

Revisions to this CAD shall be made by authorised personnel only. After inserting the revision, enter the required data in the revision sheet below. The 'Initials' has to be signed off by the personnel responsible for the change.

Rev No.	Revision Date	Revision Details	Initials
		*	







## **Table of Content**

1	GEN	IERAL	1-1
	1.1	CITATION	1-1
	1.2	APPLICABILITY	1-1
	1.3	REVOCATION	1-1
	1.4	DEFINITIONS	1-2
	1.5	COMMON REFERENCE SYSTEMS FOR AIR NAVIGATION	1-11
	1.6	MISCELLANEOUS SPECIFICATIONS	1-13
2	RES	PONSIBILITIES AND FUNCTIONS	2-1
	2.1	AIS RESPONSIBILITIES	2-1
	2.2	AIS RESPONSIBILITIES AND FUNCTIONS	2-1
	2.3	EXCHANGE OF AERONAUTICAL DATA AND AERONAUTICAL INFORMATION	2-2
	2.4	COPYRIGHT	2-3
	2.5	COST RECOVERY	2-4
3	ΛFR	ONAUTICAL INFORMATION MANAGEMENT	2_1
,	3.1	INFORMATION MANAGEMENT REQUIREMENTS	
	3.2	DATA QUALITY SPECIFICATIONS	
	3.3	AERONAUTICAL DATA AND AERONAUTICAL INFORMATION VERIFICATION AND VALIDATION	
	3.4	DATA ERROR DETECTION	
	3.5	USE OF AUTOMATION	
	3.6	QUALITY MANAGEMENT SYSTEM	
	3.7	HUMAN FACTORS CONSIDERATIONS	
	3.8	TECHNICAL PERSONNEL	
	3.9	GUIDANCE MATERIALS	
	3.10	Records	
4		PE OF AERONAUTICAL DATA AND AERONAUTICAL INFORMATION	
	4.1	SCOPE OF AERONAUTICAL DATA AND AERONAUTICAL INFORMATION	
	4.2	METADATA	
5	AER	ONAUTICAL INFORMATION PRODUCTS AND SERVICES	
	5.1	GENERAL	
	5.2	AERONAUTICAL INFORMATION IN A STANDARDISED PRESENTATION	
	5.3	DIGITAL DATA SETS	
	5.4	DISTRIBUTION SERVICES	
	5.5	Pre-flight information service	5-9
	5.6	POST-FLIGHT INFORMATION SERVICE	5-10
6	AER	ONAUTICAL INFORMATION UPDATES	6-1
	6.1	GENERAL SPECIFICATIONS	
	6.2	AERONAUTICAL INFORMATION REGULATION AND CONTROL (AIRAC)	
	6.3	AERONAUTICAL INFORMATION PRODUCT UPDATES	





## 1 General

#### 1.1 Citation

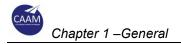
- 1.1.1 These Directives are the Civil Aviation Directive 15 Aeronautical Information Services (CAD 15 AIS), Issue 01/Revision 00, and comes into operation on 1 May 2021.
- 1.1.2 This CAD contains the standards, requirements and procedures pertaining to the provision of air traffic services. The standards and requirements in this CAD are based mainly on standards and recommended practices (SARPs) stipulated in International Civil Aviation Organisation (ICAO) Annex 15 to the Chicago Convention Aeronautical Information Services (AIS), including related guidelines stipulated in ICAO Doc 8126 Aeronautical Information Services Manual.
- 1.1.3 This CAD shall be read together with CAD 1501 Aeronautical Information Management (AIM).

## 1.2 Applicability

1.2.1 The standards specified in this CAD applies to all Aeronautical Information Services providers.

#### 1.3 Revocation

1.3.1 This CAD read together with CAD 1501 Aeronautical Information Management revokes Air Traffic Inspectorate Directives – Aeronautical Information Services Charts, Edition 2, published on 15 April 2016.



#### 1.4 Definitions

Note 1. — The objective of the aeronautical information service (AIS) is to ensure the flow of aeronautical data and aeronautical information necessary for global air traffic management (ATM) system safety, regularity, economy and efficiency in an environmentally sustainable manner. The role and importance of aeronautical data and aeronautical information changed significantly with the implementation of area navigation (RNAV), performance-based navigation (PBN), airborne computer-based navigation systems, performance-based communication (PBC), performance based surveillance (PBS), data link systems and satellite voice communications (SATVOICE). Corrupt, erroneous, late, or missing aeronautical data and aeronautical information can potentially affect the safety of air navigation.

Note 2. — These Standards and Recommended Practices (SARPs) are to be used in conjunction with the Procedures for Air Navigation Services — ICAO Abbreviations and Codes (PANS-ABC, Doc 8400).

Note 3. — These Standards and Recommended Practices are to be used in conjunction with the CAD 1501 — Aeronautical Information Management.

Note 4. — Guidance material on the organisation and operation of aeronautical information services is contained in the Aeronautical Information Services Manual (Doc 8126).

When the following terms are used in the SARPs for AIS, they have the following meanings:

**Aerodrome** means a defined area on land or water (including any buildings, installations and equipment) intended to be used either wholly or in part for the arrival, departure and surface movement of aircraft.

**Aerodrome mapping data (AMD)** means data collected for the purpose of compiling aerodrome mapping information.

Note. — Aerodrome mapping data are collected for purposes that include the improvement of the user's situational awareness, surface navigation operations, training, charting and planning.

Aerodrome mapping database (AMDB) means a collection of aerodrome mapping data organised and arranged as a structured data set.


**Aeronautical data** means a representation of aeronautical facts, concepts or instructions in a formalised manner suitable for communication, interpretation or processing.

**Aeronautical fixed service (AFS)** means a telecommunication service between specified fixed points provided primarily for the safety of air navigation and for the regular, efficient and economical operation of air services.

**Aeronautical information** means information resulting from the assembly, analysis and formatting of aeronautical data.

**Aeronautical Information Circular (AIC)** means a notice containing information that does not qualify for the origination of a NOTAM or for inclusion in the AIP, but which relates to flight safety, air navigation, technical, administrative or legislative matters.

**Aeronautical information management (AIM)** means the dynamic, integrated management of aeronautical information through the provision and exchange of quality-assured digital aeronautical data in collaboration with all parties.



**Aeronautical information product** means aeronautical data and aeronautical information provided either as digital data sets or as a standardised presentation in paper or electronic media. Aeronautical information products include:

- a) Aeronautical Information Publication (AIP), including Amendments and Supplements;
- b) Aeronautical Information Circulars (AIC);
- c) aeronautical charts;
- d) NOTAM; and
- e) digital data sets.

Note. —Aeronautical information products are intended primarily to satisfy international requirements for the exchange of aeronautical information.

**Aeronautical Information Publication (AIP)** means a publication issued by or with the authority of a State and containing aeronautical information of a lasting character essential to air navigation.

**Aeronautical information service (AIS)** means a service established within the defined area of coverage responsible for the provision of aeronautical data and aeronautical information necessary for the safety, regularity and efficiency of air navigation.

**Aeronautical information service provider** means the provider of aeronautical information services within the Kuala Lumpur and Kota Kinabalu flight information regions.

AIP Amendment means permanent changes to the information contained in the AIP.

**AIP Supplement** means temporary changes to the information contained in the AIP which are published by means of special pages.

**AIRAC** means an acronym (aeronautical information regulation and control) signifying a system aimed at advance notification, based on common effective dates, of circumstances that necessitate significant changes in operating practices.

**Air defence identification zone (ADIZ)** means special designated airspace of defined dimensions within which aircraft are required to comply with special identification and/or reporting procedures additional to those related to the provision of air traffic services (ATS).

Air traffic management (ATM) means the dynamic, integrated management of air traffic and airspace (including air traffic services, airspace management and air traffic flow management) — safely, economically and efficiently — through the provision of facilities and seamless services in collaboration with all parties and involving airborne and ground-based functions.

**Application** means manipulation and processing of data in support of user requirements (ISO 19104\*).

**Area navigation (RNAV)** means a method of navigation which permits aircraft operation on any desired flight path within the coverage of ground- or space-based navigation aids or within the limits of the capability of self-contained aids, or a combination of these.

Note. — Area navigation includes performance-based navigation as well as other operations that do not meet the definition of performance-based navigation.

**ASHTAM** means a special series NOTAM notifying by means of a specific format change in activity of a volcano, a volcanic eruption and/or volcanic ash cloud that is of significance to aircraft operations.

**Assemble** means a process of merging data from multiple sources into a database and establishing a baseline for subsequent processing.

Note. — The assemble phase includes checking the data and ensuring that detected errors and omissions are rectified.

**ATS surveillance service** means a term used to indicate a service provided directly by means of an ATS surveillance system.

\* All ISO Standards are listed at the end of this chapter.

**ATS surveillance system** means a generic term meaning variously, ADS-B, PSR, SSR or any comparable ground-based system that enables the identification of aircraft.

Note. — A comparable ground-based system is one that has been demonstrated, by comparative assessment or other methodology, to have a level of safety and performance equal to or better than monopulse SSR.

**Automatic dependent surveillance** — **broadcast (ADS-B)** is a means by which aircraft, aerodrome vehicles and other objects can automatically transmit and/or receive data such as identification, position and additional data, as appropriate, in a broadcast mode via a data link.

**Automatic dependent surveillance** — **contract (ADS-C)** is a means by which the terms of an ADS-C agreement will be exchanged between the ground system and the aircraft, via a data link, specifying under what conditions ADS-C reports would be initiated, and what data would be contained in the reports.

Note. — The abbreviated term "ADS contract" is commonly used to refer to ADS event contract, ADS demand contract, ADS periodic contract or an emergency mode.

**Automatic terminal information service (ATIS)** means the automatic provision of current, routine information to arriving and departing aircraft throughout 24 hours or a specified portion thereof:

Data link-automatic terminal information service (D-ATIS). The provision of ATIS via data link.

*Voice-automatic terminal information service (Voice-ATIS).* The provision of ATIS by means of continuous and repetitive voice broadcasts.

**Bare Earth** means surface of the Earth including bodies of water and permanent ice and snow, and excluding vegetation and manmade objects.

**Calendar** means discrete temporal reference system that provides the basis for defining temporal position to a resolution of one day (ISO 19108\*).

**Canopy** means Bare Earth supplemented by vegetation height.


**Confidence level** means the probability that the true value of a parameter is within a certain interval around the estimate of its value.

Note. — The interval is usually referred to as the accuracy of the estimate.

**Controller-pilot data link communications (CPDLC)** means a means of communication between controller and pilot, using data link for ATC communications.

**Culture** means all man-made features constructed on the surface of the Earth, such as cities, railways and canals.

Cyclic redundancy check (CRC) means a mathematical algorithm applied to the digital expression of data that provides a level of assurance against loss or alteration of data.



**Danger area** means an airspace of defined dimensions within which activities dangerous to the flight of aircraft may exist at specified times.

**Data accuracy** means a degree of conformance between the estimated or measured value and the true value.

**Data completeness** means the degree of confidence that all of the data needed to support the intended use is provided.

**Data format** means a structure of data elements, records and files arranged to meet standards, specifications or data quality requirements.

**Data integrity (assurance level)** means a degree of assurance that an aeronautical data and its value has not been lost or altered since the origination or authorised amendment.

**Data product** means data set or data set series that conforms to a data product specification (ISO 19131\*).

**Data product specification** means detailed description of a data set or data set series together with additional information that will enable it to be created, supplied to and used by another party (ISO 19131\*).

Note. — A data product specification provides a description of the universe of discourse and a specification for mapping the universe of discourse to a data set. It may be used for production, sales, end-use or other purpose.

**Data quality** means a degree or level of confidence that the data provided meet the requirements of the data user in terms of accuracy, resolution and integrity (or equivalent assurance level), traceability, timeliness, completeness and format.

**Data resolution** means a number of units or digits to which a measured or calculated value is expressed and used.

**Data set** means identifiable collection of data (ISO 19101\*).

**Data set series** means collection of data sets sharing the same product specification (ISO 19115\*).

**Data timeliness** means the degree of confidence that the data is applicable to the period of its intended use.

**Data traceability** means the degree that a system or a data product can provide a record of the changes made to that product and thereby enable an audit trail to be followed from the end-user to the originator.

**Datum** means any quantity or set of quantities that may serve as a reference or basis for the calculation of other quantities (ISO 19104\*).

**Digital Elevation Model (DEM)** means the representation of terrain surface by continuous elevation values at all intersections of a defined grid, referenced to common datum.

Note. — Digital Terrain Model (DTM) is sometimes referred to as DEM.

**Direct transit arrangements** mean a special arrangements approved by the public authorities concerned by which traffic which is pausing briefly in its passage through the Contracting State may remain under their direct control.

**Ellipsoid height (Geodetic height)** means the height related to the reference ellipsoid, measured along the ellipsoidal outer normal through the point in question.

**Feature** means abstraction of real world phenomena (ISO 19101\*).

Feature attribute means characteristic of a feature (ISO 19101\*).

Note. — A feature attribute has a name, a data type and a value domain associated with it.

**Feature operation** means operation that every instance of a feature type may perform (ISO 19110\*).

Note. — An operation upon the feature type dam is to raise the dam. The result of this operation is to raise the level of water in the reservoir.

**Feature relationship** means relationship that links instances of one feature type with instances of the same or a different feature type (ISO 19101\*).

**Feature type** means class of real world phenomena with common properties (ISO 19110\*).

Note. — In a feature catalogue, the basic level of classification is the feature type.

**Geodesic distance** means the shortest distance between any two points on a mathematically defined ellipsoidal surface.

**Geodetic datum** means a minimum set of parameters required to define location and orientation of the local reference system with respect to the global reference system/frame.

**Geoid** means the equipotential surface in the gravity field of the Earth which coincides with the undisturbed mean sea level (MSL) extended continuously through the continents.

Note. — The geoid is irregular in shape because of local gravitational disturbances (wind tides, salinity, current, etc.) and the direction of gravity is perpendicular to the geoid at every point.

**Geoid undulation** means the distance of the geoid above (positive) or below (negative) the mathematical reference ellipsoid.

Note. — In respect to the World Geodetic System — 1984 (WGS-84) defined ellipsoid, the difference between the WGS-84 ellipsoidal height and orthometric height represents WGS-84 geoid undulation.

**Gregorian calendar** means calendar in general use; first introduced in 1582 to define a year that more closely approximates the tropical year than the Julian calendar (ISO 19108\*).

Note. — In the Gregorian calendar, common years have 365 days and leap years 366 days divided into twelve sequential months.

**Height** means the vertical distance of a level, point or an object considered as a point, measured from a specific datum.

**Heliport** means an aerodrome or a defined area on a structure intended to be used wholly or in part for the arrival, departure and surface movement of helicopters.

**Human Factors principles** means principles which apply to aeronautical design, certification, training, operations and maintenance and which seek safe interface between the human and other system components by proper consideration to human performance.

*Integrity classification (aeronautical data)* means classification based upon the potential risk resulting from the use of corrupted data. Aeronautical data are classified as:

- a) routine data: there is a very low probability when using corrupted routine data that the continued safe flight and landing of an aircraft would be severely at risk with the potential for catastrophe;
- b) essential data: there is a low probability when using corrupted essential data that the continued safe flight and landing of an aircraft would be severely at risk with the potential for catastrophe; and

c) *critical data:* there is a high probability when using corrupted critical data that the continued safe flight and landing of an aircraft would be severely at risk with the potential for catastrophe.

**International airport** means any airport designated by the Contracting State in whose territory it is situated as an airport of entry and departure for international air traffic, where the formalities incident to customs, immigration, public health, animal and plant quarantine and similar procedures are carried out.

*International NOTAM office (NOF)* means an office designated by a State for the exchange of NOTAM internationally.

Logon address means a specified code used for data link logon to an ATS unit.

**Manoeuvring area** means that part of an aerodrome to be used for the take-off, landing and taxiing of aircraft, excluding aprons.

*Metadata* means data about data (ISO 19115\*).

Note. — A structured description of the content, quality, condition or other characteristics of data.

**Minimum en-route altitude (MEA)** means the altitude for an en-route segment that provides adequate reception of relevant navigation facilities and ATS communications, complies with the airspace structure and provides the required obstacle clearance.

**Minimum obstacle clearance altitude (MOCA)** means the minimum altitude for a defined segment of flight that provides the required obstacle clearance.

**Movement area** means that part of an aerodrome to be used for the take-off, landing and taxiing of aircraft, consisting of the manoeuvring area and the apron

**Navigation specification** means a set of aircraft and flight crew requirements needed to support performance-based navigation operations within a defined airspace. There are two kinds of navigation specifications:

Required navigation performance (RNP) specification. A navigation specification based on area navigation that includes the requirement for performance monitoring and alerting, designated by the prefix RNP, e.g. RNP 4, RNP APCH.

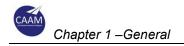
Area navigation (RNAV) specification. A navigation specification based on area navigation that does not include the requirement for performance monitoring and alerting, designated by the prefix RNAV, e.g. RNAV 5, RNAV 1.

Note 1. — The Performance-based Navigation (PBN) Manual (Doc 9613), Volume II, contains detailed guidance on navigation specifications.

Note 2. — The term RNP, previously defined as "a statement of the navigation performance necessary for operation within a defined airspace", has been removed from ICAO Annex 15 as the concept of RNP has been overtaken by the concept of PBN. The term RNP in this document is solely used in the context of navigation specifications that require performance monitoring and alerting, e.g. RNP 4 refers to the aircraft and operating requirements, including a 4 NM lateral performance with on-board performance monitoring and alerting that are detailed in Doc 9613.

**Next intended user** means the entity that receives the aeronautical data or information from the aeronautical information service.

**NOTAM** means a notice distributed by means of telecommunication containing information concerning the establishment, condition or change in any aeronautical facility, service,



procedure or hazard, the timely knowledge of which is essential to personnel concerned with flight operations.

**Obstacle** means all fixed (whether temporary or permanent) and mobile objects, or parts thereof, that:

- a) are located on an area intended for the surface movement of aircraft; or
- b) extend above a defined surface intended to protect aircraft in flight; or
- c) stand outside those defined surfaces and that have been assessed as being a hazard to air navigation.

**Obstacle/terrain data collection surface** means a defined surface intended for the purpose of collecting obstacle/terrain data.

*Origination (aeronautical data or aeronautical information)* mean the creation of the value associated with new data or information or the modification of the value of existing data or information.

**Originator** (aeronautical data or aeronautical information) means an entity that is accountable for data or information origination and/or from which the AIS organisation receives aeronautical data and aeronautical information.

**Orthometric height** means height of a point related to the geoid, generally presented as an MSL elevation.

**Performance-based communication (PBC)** means communication based on performance specifications applied to the provision of air traffic services.

Note. — An RCP specification includes communication performance requirements that are allocated to system components in terms of the communication to be provided and associated transaction time, continuity, availability, integrity, safety and functionality needed for the proposed operation in the context of a particular airspace concept.

**Performance-based navigation (PBN)** means area navigation based on performance requirements for aircraft operating along an ATS route, on an instrument approach procedure or in a designated airspace.

Note. — Performance requirements are expressed in navigation specifications (RNAV specification, RNP specification) in terms of accuracy, integrity, continuity, availability and functionality needed for the proposed operation in the context of a particular airspace concept.


**Performance-based surveillance (PBS)** means surveillance based on performance specifications applied to the provision of air traffic services.

Note. — An RSP specification includes surveillance performance requirements that are allocated to system components in terms of the surveillance to be provided and associated data delivery time, continuity, availability, integrity, accuracy of the surveillance data, safety and functionality needed for the proposed operation in the context of a particular airspace concept.

**Portrayal** means presentation of information to humans (ISO 19117\*).

**Position (geographical)** means a set of coordinates (latitude and longitude) referenced to the mathematical reference ellipsoid which define the position of a point on the surface of the Earth.

**Post spacing** means angular or linear distance between two adjacent elevation points.



**Precision** means the smallest difference that can be reliably distinguished by a measurement process.

Note. — In reference to geodetic surveys, precision is a degree of refinement in performance of an operation or a degree of perfection in the instruments and methods used when taking measurements.

**Pre-flight information bulletin (PIB)** means a presentation of current NOTAM information of operational significance, prepared prior to flight.

**Prohibited area** means an airspace of defined dimensions, above the land areas or territorial waters of a State, within which the flight of aircraft is prohibited.

**Quality** means a degree to which a set of inherent characteristics fulfils requirements (ISO 9000\*).

Note 1. — The term "quality" can be used with adjectives such as poor, good or excellent.

Note 2. — "Inherent", as opposed to "assigned", means existing in something, especially as a permanent characteristic.

**Quality assurance** means part of quality management focused on providing confidence that quality requirements will be fulfilled (ISO 9000\*).

**Quality control** means part of quality management focused on fulfilling quality requirements (ISO 9000\*).

**Quality management** means coordinated activities to direct and control an organisation with regard to quality (ISO 9000\*).

**Radio navigation service** means a service providing guidance information or position data for the efficient and safe operation of aircraft supported by one or more radio navigation aids.

**Required communication performance (RCP) specification** means a set of requirements for air traffic service provision and associated ground equipment, aircraft capability, and operations needed to support performance-based communication.

**Required surveillance performance (RSP) specification** means a set of requirements for air traffic service provision and associated ground equipment, aircraft capability, and operations needed to support performance-based surveillance.

**Requirement** means need or expectation that is stated, generally implied or obligatory (ISO 9000\*).

Note 1. — "Generally implied" means that it is custom or common practice for the organisation, its customers and other interested parties, that the need or expectation under consideration is implied.


Note 2. — A qualifier can be used to denote a specific type of requirement, e.g. product requirement, quality management requirement, customer requirement.

Note 3. — A specified requirement is one which is stated, for example, in a document.

Note 4. — Requirements can be generated by different interested parties.

**Restricted area** means an airspace of defined dimensions, above the land areas or territorial waters of a State, within which the flight of aircraft is restricted in accordance with certain specified conditions.

Route stage means a route or portion of a route flown without an intermediate landing.



**SNOWTAM** means a special series NOTAM given in a standard format providing a surface condition report notifying the presence or cessation of hazardous conditions due to snow, ice, slush, frost, standing water or water associated with snow, slush, ice or frost on the movement area.

**Station declination** means an alignment variation between the zero-degree radial of a VOR and true north, determined at the time the VOR station is calibrated.

**Terrain** means the surface of the Earth containing naturally occurring features such as mountains, hills, ridges, valleys, bodies of water, permanent ice and snow, and excluding obstacles.

**Traceability** means the ability to trace the history, application or location of that which is under consideration (ISO 9000\*).

Note. — When considering product, traceability can relate to:

- a) the origin of materials and parts;
- b) the processing history; and
- c) the distribution and location of the product after delivery.

**Validation** means confirmation, through the provision of objective evidence, that the requirements for a specific intended use or application have been fulfilled (ISO 9000\*).

**Verification** means confirmation, through the provision of objective evidence, that specified requirements have been fulfilled (ISO 9000\*).

Note. — The term "verified" is used to designate the corresponding status.

**VOLMET** means meteorological information for aircraft in flight.

Data link-VOLMET (D-VOLMET). Provision of current aerodrome routine meteorological reports (METAR) and aerodrome special meteorological reports (SPECI), aerodrome forecasts (TAF), SIGMET, special air-reports not covered by a SIGMET and, where available, AIRMET via data link.

*VOLMET broadcast*. Provision, as appropriate, of current METAR, SPECI, TAF and SIGMET by means of continuous and repetitive voice broadcasts.

## 1.5 Common reference systems for air navigation

- 1.5.1 Horizontal reference system
- 1.5.1.1 World Geodetic System 1984 (WGS-84) shall be used as the horizontal (geodetic) reference system for international air navigation. Consequently, published aeronautical geographical coordinates (indicating latitude and longitude) shall be expressed in terms of the WGS-84 geodetic reference datum
  - Note 1. Comprehensive guidance material concerning WGS-84 is contained in the World Geodetic System 1984 (WGS-84) Manual (Doc 9674).
- 1.5.1.2 In precise geodetic applications and some air navigation applications, temporal changes in the tectonic plate motion and tidal effects on the Earth's crust should be modelled and estimated. To reflect the temporal effect, an epoch should be included with any set of absolute station coordinates.
  - Note 1. The epoch of the WGS-84 (G873) reference frame is 1997.0 while the epoch of the latest updated WGS-84 (G1150) reference frame, which includes plate motion model, is 2001.0. (G indicates that the coordinates were obtained through Global Positioning System (GPS) techniques, and the number following G indicates the GPS week when these coordinates were implemented in the United States of America's National Geospatial-Intelligence Agency's (NGA's) precise ephemeris estimation process.)
  - Note 2. The set of geodetic coordinates of globally distributed permanent GPS tracking stations for the most recent realisation of the WGS-84 reference frame (WGS-84 (G1150)) is provided in Doc 9674. For each permanent GPS tracking station, the accuracy of an individually estimated position in WGS-84 (G1150) has been in the order of 1 cm ( $1\sigma$ ).
  - Note 3. Another precise worldwide terrestrial coordinate system is the International Earth Rotation Service (IERS) Terrestrial Reference System (ITRS), and the realisation of ITRS is the IERS Terrestrial Reference Frame (ITRF). Guidance material regarding the ITRS is provided in Appendix C of Doc 9674. The most current realisation of the WGS-84 (G1150) is referenced to the ITRF 2000 epoch. The WGS-84 (G1150) is consistent with the ITRF 2000 and in practical realisation the difference between these two systems is in the one to two centimetre range worldwide, meaning WGS-84 (G1150) and ITRF 2000 are essentially identical.
- 1.5.2 Vertical reference system
- 1.5.2.1 Mean sea level (MSL) datum, shall be used as the vertical reference system for international air navigation.
  - Note 1. The geoid globally most closely approximates MSL. It is defined as the equipotential surface in the gravity field of the Earth which coincides with the undisturbed MSL extended continuously through the continents.

- Note 2. Gravity-related heights (elevations) are also referred to as orthometric heights while distances of points above the ellipsoid are referred to as ellipsoidal heights.
- 1.5.2.2 The Earth Gravitational Model 1996 (EGM-96), shall be used by international air navigation as the global gravity model.
- 1.5.2.3 At those geographical positions where the accuracy of EGM-96 does not meet the accuracy requirements for elevation and geoid undulation on the basis of EGM-96 data, regional, national or local geoid models containing high resolution (short wavelength) gravity field data shall be developed and used. When a geoid model other than the EGM-96 model is used, a description of the model used, including the parameters required for height transformation between the model and EGM-96, shall be provided in the Aeronautical Information Publication (AIP).

Note. — Specifications concerning determination and reporting (accuracy of field work and data integrity) of elevation and geoid undulation at specific positions at aerodromes/heliports are given in the CAD 1501 — Aeronautical Information Management, Appendix 1.

- 1.5.3 Temporal reference system
- 1.5.3.1 The Gregorian calendar and Coordinated Universal Time (UTC) shall be used as the temporal reference system for international civil aviation.
  - Note 1. A value in the time domain is a temporal position measured relative to a temporal reference system.
  - Note 2. UTC is a time scale maintained by the Bureau International de l'Heure and the IERS and forms the basis of a coordinated dissemination of standard frequencies and time signals.
  - Note 3. Guidance material relating to UTC is contained in Attachment D of CAD 5 Units of Measurement to be Used in Air and Ground Operations.
  - Note 4. ISO Standard 8601\* specifies the use of the Gregorian calendar and 24-hour local or UTC for information interchange while ISO Standard 19108\* prescribes the Gregorian calendar and UTC as the primary temporal reference system for use with geographic information.
- 1.5.3.2 When a different temporal reference system is used for some applications, the feature catalogue, or the metadata associated with an application schema or a data set, as appropriate, shall include either a description of that system or a citation for a document that describes that temporal reference system.
  - Note. ISO Standard 19108\*, Annex D, describes some aspects of calendars that may have to be considered in such a description.

## 1.6 Miscellaneous specifications

- 1.6.1 Aeronautical information products intended for international distribution shall include English text for those parts expressed in plain language.
- 1.6.2 Place names shall be spelt in conformity with local usage, transliterated, when necessary, into the Latin alphabet.
- 1.6.3 Units of measurement used in the origination, processing and distribution of aeronautical data and aeronautical information shall be consistent with the tables contained in Civil Aviation Directives 5 Units of Measurement to be Used in Air and Ground Operations.
- 1.6.4 ICAO abbreviations shall be used in the aeronautical information services whenever they are appropriate and their use will facilitate distribution of aeronautical data and aeronautical information.

Note: \* ISO Standard

9000 — Quality Management Systems — Fundamentals and Vocabulary

19101 — Geographic information — Reference model

19104 — Geographic information — Terminology

19108 — Geographic information — Temporal schema

19109 — Geographic information — Rules for application schema

19110 — Geographic information — Feature cataloguing schema

19115 — Geographic information — Metadata

19117 — Geographic information — Portrayal

19131 — Geographic information — Data product specification





# 2 Responsibilities and Functions

#### 2.1 AIS responsibilities

- 2.1.1 The AIS provider shall provide an aeronautical information service (AIS).
- 2.1.2 The AIS provider shall arrange for the provision of aeronautical data and aeronautical information over the territory of Malaysia and those areas over the high seas for which Malaysia is responsible for the provision of air traffic services (ATS).
- 2.1.3 The Air Traffic Management (ATM) Division of the Civil Aviation Authority of Malaysia (CAAM) is designated as the AIS provider by the Authority for providing such services in accordance with this directive.
  - Note. The organisation of the AIS provider consists of the AIS Headquarters, Kuala Lumpur NOTAM Office (NOF) and AIS Units that are established at certain aerodromes listed in Malaysia AIP Part GEN 3.
- 2.1.4 The aeronautical data and aeronautical information provided by the AIS provider shall clearly indicate that they are provided under the authority of the Authority.
- 2.1.5 The AIS provider shall ensure that the aeronautical data and aeronautical information provided are complete, timely and of required quality in accordance with 3.2.
- 2.1.6 The AIS provider shall establish formal arrangement with the originators of aeronautical data and aeronautical information in relation to the timely and complete provision of aeronautical data and aeronautical information.

## 2.2 AIS responsibilities and functions

- 2.2.1 The AIS provider shall ensure that aeronautical data and aeronautical information necessary for the safety, regularity or efficiency of air navigation are made available in a form suitable for the operational requirements of the ATM community, including:
  - a) those involved in flight operations, including flight crews, flight planning and flight simulators; and
  - b) the ATS unit responsible for flight information service and the services responsible for pre-flight information.
  - Note. A description of the ATM community is contained in the Global Air Traffic Management Operational Concept (Doc 9854).
- 2.2.2 The AIS provider shall receive, collate or assemble, edit, format, publish/store and distribute aeronautical data and aeronautical information concerning the entire territory of Malaysia as well as those areas over the high seas in which Malaysia



is responsible for the provision of ATS. Aeronautical data and aeronautical information shall be provided as aeronautical information products.

Note. — An AIS may include origination functions.

2.2.3 Where 24-hour service is not provided, service shall be available during the whole period an aircraft is in flight in the area of responsibility of an AIS, plus a period of at least two hours before and after such a period. The service shall also be available at such other time as may be requested by an appropriate ground organisation.

Note. — The NOF located at the KL International airport and the AIS Units listed in GEN 3.1 AIP Malaysia have been designated to provide 24 hour AIS.

- 2.2.4 The AIS provider shall, in addition, obtain aeronautical data and aeronautical information to enable it to provide pre-flight information service and to meet the need for in-flight information:
  - a) from the AIS of other States;
  - b) from other sources that may be available.

Note. — One such source is the subject of a provision in 5.6.

- 2.2.5 Aeronautical data and aeronautical information obtained under 2.2.4 a) shall, when distributed, be clearly identified as having the authority of the originating State.
- 2.2.6 Aeronautical data and aeronautical information obtained under 2.2.4 b) shall, if possible, be verified before distribution and if not verified shall, when distributed, be clearly identified as such.
- 2.2.7 An AIS shall promptly make available to the AIS of other States any aeronautical data and aeronautical information necessary for the safety, regularity or efficiency of air navigation required by them, to enable them to comply with 2.2.1.

## 2.3 Exchange of aeronautical data and aeronautical information

- 2.3.1 The AIS provider shall designate the office to which all elements of aeronautical information products provided by other States shall be addressed. Such an office shall be qualified to deal with requests for aeronautical data and aeronautical information originated by other States.
- 2.3.2 Where more than one international NOTAM office is designated within a State, the extent of responsibility and the territory covered by each office shall be defined.
- 2.3.3 An AIS provider shall arrange, as necessary, to satisfy operational requirements for the issuance and receipt of NOTAM distributed by telecommunication.

Note. — The issuance and receipt of NOTAM distributed by telecommunication between the Kuala Lumpur NOF and other NOF are as listed in AIP GEN 3.5.



- 2.3.4 Wherever practicable, direct contact between AIS shall be established in order to facilitate the international exchange of aeronautical data and aeronautical information.
- 2.3.5 Except as provided in 2.3.7, one copy of each of the following aeronautical information products (where available) that have been requested by the AIS of an ICAO Contracting State shall be made available by the ATM (AIS HQ) and provided in the mutually agreed form(s), without charge, even where authority for publication/storage and distribution has been delegated to a non-governmental agency:
  - a) Aeronautical Information Publication (AIP), including Amendments and Supplements;
  - b) Aeronautical Information Circulars (AIC);
  - c) NOTAM; and
  - d) aeronautical charts.
- 2.3.6 The exchange of more than one copy of the elements of aeronautical information products and other air navigation documents, including those containing air navigation legislation and regulations, shall be subject to bilateral agreement between ICAO Contracting States.
- 2.3.7 When aeronautical data and aeronautical information are provided in the form of digital data sets to be used by the AIS, they shall be provided on the basis of agreement between the ICAO Contracting States concerned.
- 2.3.8 The procurement of aeronautical data and aeronautical information, including the elements of aeronautical information products, and other air navigation documents, including those containing air navigation legislation and regulations, by States other than ICAO Contracting States and by other entities shall be subject to separate agreement with the originating State.
- 2.3.9 Globally interoperable aeronautical data and aeronautical information exchange models shall be used for the provision of data sets.
  - Note 1. Specifications concerning globally interoperable aeronautical data and aeronautical information exchange models are contained in the CAD 1501 Aeronautical Information Management.
  - Note 2. Guidance material on globally interoperable aeronautical data and aeronautical information exchange models is contained in Doc 8126.

## 2.4 Copyright

2.4.1 Any aeronautical information product which has been granted copyright protection by the ATM, CAAM and provided to another State in accordance with 2.3 shall only be made available to a third party on the condition that the third party is made



aware that the product is copyright protected and provided that it is appropriately annotated that the product is subject to copyright by the originating State.

2.4.2 When aeronautical data and aeronautical information are provided to a State in accordance with 2.3.7, the receiving State shall not provide the digital data sets of the Malaysia to any third party without the consent of the ATM, CAAM.

## 2.5 Cost recovery

2.5.1 (Reserved)





# 3 Aeronautical Information Management

#### 3.1 Information management requirements

3.1.1 The information management resources and processes established by an aeronautical information service (AIS) shall be adequate to ensure the timely collection, processing, storing, integration, exchange and delivery of quality-assured aeronautical data and aeronautical information within the air traffic management (ATM) system.

## 3.2 Data quality specifications

## 3.2.1 Data accuracy

The order of accuracy for aeronautical data shall be in accordance with its intended use.

Note. — Specifications concerning the order of accuracy (including confidence level) for aeronautical data are contained in the CAD 1501 — Aeronautical Information Management, Appendix 1.

#### 3.2.2 Data resolution

The order of resolution of aeronautical data shall be commensurate with the actual data accuracy.

Note 1. — Specifications concerning the resolution of aeronautical data are contained in the CAD 1501 — Aeronautical Information Management, Appendix 1.

Note 2. — The resolution of the data contained in the database may be the same or finer than the publication resolution.

## 3.2.3 Data integrity

3.2.3.1 The integrity of aeronautical data shall be maintained throughout the data chain from origination to distribution to the next intended user.

Note. — Specifications concerning the integrity classification related to aeronautical data are contained in the CAD 1501 — Aeronautical Information Management, Appendix 1.

- 3.2.3.2 Based on the applicable integrity classification, procedures shall be put in place in order to:
  - a) for routine data: avoid corruption throughout the processing of the data;
  - for essential data: assure corruption does not occur at any stage of the entire process and include additional processes as needed to address potential risks in the overall system architecture to further assure data integrity at this level; and



c) for critical data: assure corruption does not occur at any stage of the entire process and include additional integrity assurance processes to fully mitigate the effects of faults identified by thorough analysis of the overall system architecture as potential data integrity risks.

## 3.2.4 Data traceability

Traceability of aeronautical data shall be ensured and retained as long as the data is in use

#### 3.2.5 Data timeliness

Timeliness of aeronautical data shall be ensured by including limits on the effective period of the data elements.

Note 1. — These limits may be associated with individual data elements or data sets.

Note 2. — If the effective period is defined for a data set, it will account for the effective dates of all of the individual data elements.

#### 3.2.6 Data completeness

Completeness of aeronautical data shall be ensured in order to support its intended use.

#### 3.2.7 Data format

The format of delivered aeronautical data shall be adequate to ensure that the data is interpreted in a manner that is consistent with its intended use.

#### 3.3 Aeronautical data and aeronautical information verification and validation

- 3.3.1 Material to be issued as part of an aeronautical information product shall be thoroughly checked before it is submitted to the AIS in order to ensure that all necessary information has been included and that it is correct in detail.
- 3.3.2 An AIS shall establish verification and validation procedures which ensure that upon receipt of aeronautical data and aeronautical information, quality requirements are met.

## 3.4 Data error detection

- 3.4.1 Digital data error detection techniques shall be used during the transmission and/or storage of aeronautical data and digital data sets.
- 3.4.2 Digital data error detection techniques shall be used in order to maintain the integrity levels as specified in 3.2.3.

Note. — Detailed specifications concerning digital data error detection techniques are contained in the CAD 1501 — Aeronautical Information Management.



#### 3.5 Use of automation

- 3.5.1 Automation shall be applied in order to ensure the quality, efficiency and cost-effectiveness of aeronautical information services.
  - Note. Guidance material on the development of databases and the establishment of data exchange services is contained in Doc 8126.
- 3.5.2 Due consideration to the integrity of data and information shall be given when automated processes are implemented and mitigating steps taken where risks are identified.
  - Note. Risks of altering the integrity of data and information may be introduced by automated processes in cases of unexpected systems behaviours.
- 3.5.3 In order to meet the data quality requirements, automation shall:
  - enable digital aeronautical data exchange between the parties involved in the data processing chain; and
  - b) use aeronautical information exchange models and data exchange models designed to be globally interoperable.

## 3.6 Quality management system

- 3.6.1 Quality management systems shall be implemented and maintained encompassing all functions of an AIS, as outlined in 2.2. The execution of such quality management systems shall be made demonstrable for each function stage.
  - Note. Guidance material is contained in the Manual on the Quality Management System for Aeronautical Information Services (Doc 9839) (planned for development by November 2019).
- 3.6.2 Quality management should be applicable to the whole aeronautical data chain from data origination to distribution to the next intended user, taking into consideration the intended use of data.
- 3.6.3 The quality management system established in accordance with 3.6.1 should follow the ISO 9000 series of quality assurance standards and be certified by an accredited certification body.
- 3.6.4 Within the context of the established quality management system, the competencies and the associated knowledge, skills and abilities required for each function shall be identified, and personnel assigned to perform those functions shall be appropriately trained. Processes shall be in place to ensure that personnel possess the competencies required to perform specific assigned functions. Appropriate records shall be maintained so that the qualifications of personnel can be confirmed. Initial and periodic assessments shall be established that require personnel to demonstrate the required competencies. Periodic assessments of personnel shall be used as a means to detect and correct shortfalls in knowledge, skills and abilities.



- 3.6.5 Each quality management system shall include the necessary policies, processes and procedures, including those for the use of metadata, to ensure and verify that aeronautical data is traceable throughout the aeronautical information data chain so as to allow any data anomalies or errors detected in use to be identified by root cause, corrected and communicated to affected users.
- 3.6.6 The established quality management system shall provide users with the necessary assurance and confidence that distributed aeronautical data and aeronautical information satisfy the aeronautical data quality requirements.
- 3.6.7 All necessary measures shall be taken to monitor compliance with the quality management system in place.
- 3.6.8 Demonstration of compliance of the quality management system applied shall be by audit. If nonconformity is identified, initiating action to correct its cause shall be determined and taken without undue delay. All audit observations and remedial actions shall be evidenced and properly documented.

#### 3.7 Human factors considerations

- 3.7.1 The organisation of an AIS as well as the design, contents, processing and distribution of aeronautical data and aeronautical information shall take into consideration human factors principles which facilitate their optimum utilisation.
- 3.7.2 Due consideration shall be given to the integrity of information where human interaction is required and mitigating steps taken where risks are identified.
  - Note. This may be accomplished through the design of systems, operating procedures or improvements in the operating environment.

#### 3.8 Technical personnel

- 3.8.1 With respect to the qualification and training of AIS personnel in 3.6.4, AIS provider shall establish procedures to ensure that all its personnel possess the skills and competencies required in the provision of aeronautical services.
- 3.8.2 The AIS provider shall establish a training policy and programme for the AIS technical personnel including, when applicable, initial, recurrent and specialised training.
- 3.8.3 The AIS provider shall ensure that the AIS technical personnel undergo a suitable period of supervised on-the-job training before being tasked for duties.
- 3.8.4 A job description shall be developed for the technical staff. Initial and periodic assessment shall be established to demonstrate the required competencies.

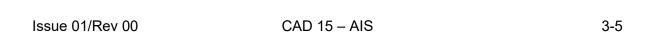


#### 3.9 Guidance materials

- 3.9.1 The AIS provider shall ensure that relevant ICAO documents and other technical and regulatory publications are readily available to all AIS technical staff.
- 3.9.2 A technical library should be available, to include any method to ensure receipt, control and distribution of the necessary technical documentation. The library shall be kept and maintained to ensure the currency of the documentations.

#### 3.10 Records

- 3.10.1 The AIS provider shall maintain documents and records of operation and maintenance of the service. These documents shall include, but not limited to:
  - a) record of malfunction or fault of critical safety facilities and equipment;
  - b) record of training programme and plan for each AIS technical staff;
  - c) record and copy of certificates of all related trainings for each staff including where applicable, initial, OJT, recurrent and specialised training;
  - d) record of initial and periodic assessment for each AIS technical staff.









# 4 Scope of Aeronautical Data and Aeronautical Information

Note. — The scope of aeronautical data and aeronautical information provides the minimum requirement to support aeronautical information products and services, aeronautical navigation data bases, air navigation applications and air traffic management (ATM) systems.

## 4.1 Scope of aeronautical data and aeronautical information

- 4.1.1 The aeronautical data and aeronautical information to be received and managed by the aeronautical information service (AIS) shall include at least the following sub-domains:
  - a) national regulations, rules and procedures;
  - b) aerodromes and heliports;
  - c) airspace;
  - d) air traffic services (ATS) routes;
  - e) instrument flight procedures;
  - f) radio navigation aids/systems;
  - g) obstacles;
  - h) terrain; and
  - i) geographic information.

Note 1. — Detailed specifications concerning the content of each sub-domain are contained in the CAD 1501 — Aeronautical Information Management, Appendix 1.

- Note 2. Aeronautical data and aeronautical information in each sub-domain may be originated by more than one organisation or authority.
- 4.1.2 Determination and reporting of aeronautical data shall be in accordance with the accuracy and integrity classification required to meet the needs of the end-user of aeronautical data.

Note. — Specifications concerning the accuracy and integrity classification related to aeronautical data are contained in the CAD 1501 — Aeronautical Information Management, Appendix 1.

#### 4.2 Metadata

- 4.2.1 Metadata shall be collected for aeronautical data processes and exchange points.
- 4.2.2 Metadata collection shall be applied throughout the aeronautical information data chain, from origination to distribution to the next intended user.
  - Note. Detailed specifications concerning metadata are contained in the CAD 1501 Aeronautical Information Management.







## 5 Aeronautical Information Products and Services

#### 5.1 General

5.1.1 Aeronautical information shall be provided in the form of aeronautical information products and associated services.

Note. — Specifications concerning the order of resolution of aeronautical data provided for each aeronautical information product are contained in the CAD 1501 — Aeronautical Information Management, Appendix 1.

5.1.2 When aeronautical data and aeronautical information are provided in multiple formats, processes shall be implemented to ensure data and information consistency between formats.

## 5.2 Aeronautical information in a standardised presentation

5.2.1 Aeronautical information provided in a standardised presentation shall include the aeronautical information publication (AIP), AIP Amendments, AIP Supplements, AIC, NOTAM and aeronautical charts.

Note 1. — Detailed specifications about AIP, AIP Amendments, AIP Supplements, AIC and NOTAM are contained in the CAD 1501 — Aeronautical Information Management.

Note 2. — Cases where digital data sets may replace the corresponding elements of the standardised presentation are detailed in the CAD 1501 — Aeronautical Information Management.

- 5.2.1.1 The AIP, AIP Amendment, AIP Supplement and AIC shall be provided on paper and/or as an electronic document.
- 5.2.1.2 The AIP Amendment, AIP Supplement and AIC when provided as an electronic document (eAIP) should allow for both displaying on electronic devices and printing on paper.

## 5.2.2 Aeronautical Information Publication

Note 1. — The AIP is intended primarily to satisfy international requirements for the exchange of aeronautical information of a lasting character essential to air navigation.

Note 2. — The AIP constitutes the basic information source for permanent information and long duration temporary changes.

#### AIP shall include:

- a) a statement of the competent authority responsible for the air navigation facilities, services or procedures covered by the AIP;
- b) the general conditions under which the services or facilities are available for international use;



- a list of significant differences between the national regulations and practices
  of AIS provider and the related ICAO Standards, Recommended Practices
  and Procedures, given in a form that would enable a user to differentiate
  readily between the requirements of Malaysia and the related ICAO
  provisions;
- the choice made by AIS provider in each significant case where an alternative course of action is provided for ICAO Standards, Recommended Practices and Procedures.

## 5.2.3 AIP Supplement

A checklist of valid AIP Supplements shall be regularly provided.

Note. — Detailed specifications concerning the frequency for providing checklists of valid AIP Supplements are contained in the CAD 1501 — Aeronautical Information Management.

- 5.2.4 Aeronautical Information Circulars (AIC)
- 5.2.4.1 An AIC shall be used to provide:
  - a) a long-term forecast of any major change in legislation, regulations, procedures or facilities; or
  - b) information of a purely explanatory or advisory nature liable to affect flight safety; or
  - c) information or notification of an explanatory or advisory nature concerning technical, legislative or purely administrative matters.
- 5.2.4.2 An AIC shall not be used for information that qualifies for inclusion in AIP and NOTAM.
- 5.2.4.3 The validity of AIC currently in force shall be reviewed at least once a year.
- 5.2.4.4 A checklist of currently valid AIC shall be regularly provided.

Note. — Detailed specifications concerning the frequency for providing checklists of valid AIC are contained in the CAD 1501 — Aeronautical Information Management.

#### 5.2.5 Aeronautical charts

Note. — CAD 4 — Aeronautical Charts provides Standards and Recommended Practices including provision requirements for each chart type.

- 5.2.5.1 The aeronautical charts listed below shall, when available for designated international aerodromes/heliports, form part of the AIP, or be provided separately to recipients of the AIP:
  - a) Aerodrome/Heliport Chart ICAO;



- b) Aerodrome Ground Movement Chart ICAO;
- c) Aerodrome Obstacle Chart ICAO Type A;
- d) Aerodrome Obstacle Chart ICAO Type B (when available);
- e) Aerodrome Terrain and Obstacle Chart ICAO (Electronic);
- f) Aircraft Parking/Docking Chart ICAO;
- g) Area Chart ICAO;
- h) ATC Surveillance Minimum Altitude Chart ICAO;
- Instrument Approach Chart ICAO;
- j) Precision Approach Terrain Chart ICAO;
- k) Standard Arrival Chart Instrument (STAR) ICAO;
- I) Standard Departure Chart Instrument (SID) ICAO; and
- m) Visual Approach Chart ICAO.

Note. — A page pocket may be used in the AIP to include the Aerodrome Terrain and Obstacle Chart — ICAO (Electronic) on appropriate electronic media.

- 5.2.5.2 The Enroute Chart ICAO shall, when available, form part of the AIP, or be provided separately to recipients of the AIP.
- 5.2.5.3 The aeronautical charts listed below shall, when available, be provided as aeronautical information products:
  - a) World Aeronautical Chart ICAO 1:1 000 000;
  - b) Aeronautical Chart ICAO 1:500 000;
  - c) Aeronautical Navigation Chart ICAO Small Scale; and
  - d) Plotting Chart ICAO chart.
- 5.2.5.4 Electronic aeronautical charts shall be provided based on digital databases and the use of geographic information systems.
- 5.2.5.5 The chart resolution of aeronautical data shall be that as specified for a particular chart.

Note. — Specifications concerning the chart resolution for aeronautical data are contained in the CAD 1501 — Aeronautical Information Management, Appendix 1.



#### 5.2.6 NOTAM

Note. — Detailed specifications for NOTAM, including formats for SNOWTAM and ASHTAM, are contained in the CAD 1501 — Aeronautical Information Management.

5.2.6.1 A checklist of valid NOTAM shall be regularly provided.

Note. — Detailed specifications concerning the frequency for providing checklists of valid NOTAM are contained in the CAD 1501 — Aeronautical Information Management.

# 5.3 Digital data sets

#### 5.3.1 General

- 5.3.1.1 Digital data shall be in the form of the following data sets:
  - a) AIP data set;
  - b) terrain data sets;
  - c) obstacle data sets;
  - d) aerodrome mapping data sets; and
  - e) instrument flight procedure data sets.

Note. — Detailed specifications concerning the content of the digital data sets are contained in the CAD 1501 — Aeronautical Information Management.

5.3.1.2 Each data set shall be provided to the next intended user together with at least the minimum set of metadata that ensures traceability.

Note. — Detailed specifications concerning metadata are contained in the CAD 1501 — Aeronautical Information Management.

- 5.3.1.3 A checklist of valid data sets shall be regularly provided.
- 5.3.2 AIP data set
- 5.3.2.1 An AIP data set shall be provided covering the extent of information as provided in the AIP.
- 5.3.2.2 When it is not possible to provide a complete AIP data set, the data subset(s) that are available shall be provided.
- 5.3.2.3 The AIP data set shall contain the digital representation of aeronautical information of lasting character (permanent information and long duration temporary changes) essential to air navigation.



#### 5.3.3 Terrain and obstacle data sets

Note 1. — Numerical requirements for terrain and obstacle data sets are contained in the CAD 1501 — Aeronautical Information Management, Appendices 1 and 8.

Note 2. — Requirements for terrain and obstacle data collection surfaces are contained in the CAD 1501 — Aeronautical Information Management, Appendix 8.

- 5.3.3.1 The coverage areas for terrain and obstacle data sets shall be specified as:
  - a) Area 1: the entire territory of Malaysia;
  - b) Area 2: within the vicinity of an aerodrome, subdivided as follows:
    - 1) Area 2a: a rectangular area around a runway that comprises the runway strip plus any clearway that exists;
      - Note. See CAD 14, Volume I, Chapter 3, for dimensions for runway strips.
    - 2) Area 2b: an area extending from the ends of Area 2a in the direction of departure, with a length of 10 km and a splay of 15 per cent to each side;
    - 3) Area 2c: an area extending outside Area 2a and Area 2b at a distance of not more than 10 km from the boundary of Area 2a; and
    - 4) Area 2d: an area outside Areas 2a, 2b and 2c up to a distance of 45 km from the aerodrome reference point, or to an existing terminal control area (TMA) boundary, whichever is nearest;
  - c) Area 3: the area bordering an aerodrome movement area that extends horizontally from the edge of a runway to 90 m from the runway centre line and 50 m from the edge of all other parts of the aerodrome movement area; and
  - d) Area 4: the area extending 900 m prior to the runway threshold and 60 m each side of the extended runway centre line in the direction of the approach on a precision approach runway, Category II or III.
- 5.3.3.2 Where the terrain at a distance greater than 900 m (3 000 ft) from the runway threshold is mountainous or otherwise significant, the length of Area 4 shall be extended to a distance not exceeding 2 000 m (6 500 ft) from the runway threshold.
- 5.3.3.3 Terrain data sets
- 5.3.3.3.1 Terrain data sets shall contain the digital representation of the terrain surface in the form of continuous elevation values at all intersections (points) of a defined grid, referenced to common datum.
- 5.3.3.3.2 Terrain data shall be provided for Area 1.



- 5.3.3.3 For aerodromes regularly used by international civil aviation, terrain data shall be provided for:
  - a) Area 2a;
  - b) the take-off flight path area; and
  - c) an area bounded by the lateral extent of the aerodrome obstacle limitation surfaces.
- 5.3.3.3.4 For aerodromes regularly used by international civil aviation, additional terrain data shall be provided within Area 2 as follows:
  - a) in the area extending to a 10-km radius from the ARP; and
  - b) within the area between 10 km and the TMA boundary or a 45-km radius (whichever is smaller), where terrain penetrates a horizontal terrain data collection surface specified as 120 m above the lowest runway elevation.
- 5.3.3.5 Arrangements shall be made for coordinating the provision of terrain data for adjacent aerodromes where their respective coverage areas overlap to assure that the data for the same terrain is correct.
- 5.3.3.3.6 For those aerodromes located near territorial boundaries, arrangements shall be made between Malaysia and the States concerned to share terrain data.
- 5.3.3.3.7 For aerodromes regularly used by international civil aviation, terrain data shall be provided for Area 3.
- 5.3.3.3.8 For aerodromes regularly used by international civil aviation, terrain data shall be provided for Area 4 for all runways where precision approach Category II or III operations have been established and where detailed terrain information is required by operators to enable them to assess the effect of terrain on decision height determination by use of radio altimeters.
- 5.3.3.3.9 Where additional terrain data is collected to meet other aeronautical requirements, the terrain data sets shall be expanded to include this additional data.
- 5.3.3.4 Obstacle data sets
- 5.3.3.4.1 Obstacle data sets shall contain the digital representation of the vertical and horizontal extent of obstacles.
- 5.3.3.4.2 Obstacle data shall not be included in terrain data sets.
- 5.3.3.4.3 Obstacle data shall be provided for obstacles in Area 1 whose height is 100 m or higher above ground.



- 5.3.3.4.4 For aerodromes regularly used by international civil aviation, obstacle data shall be provided for all obstacles within Area 2 that are assessed as being a hazard to air navigation.
- 5.3.3.4.5 For aerodromes regularly used by international civil aviation, obstacle data shall be provided for:
  - a) Area 2a for those obstacles that penetrate an obstacle data collection surface outlined by a rectangular area around a runway that comprises the runway strip plus any clearway that exists. The Area 2a obstacle collection surface shall have a height of 3 m above the nearest runway elevation measured along the runway centre line, and for those portions related to a clearway, if one exists, at the elevation of the nearest runway end;
  - b) objects in the take-off flight path area which project above a plane surface having a 1.2 per cent slope and having a common origin with the take-off flight path area; and
  - c) penetrations of the aerodrome obstacle limitation surfaces.

Note. — Take-off flight path areas are specified in CAD 4, 3.8.2. Aerodrome obstacle limitation surfaces are specified in CAD 14, Volume 1, Chapter 4.

- 5.3.3.4.6 For aerodromes regularly used by international civil aviation, obstacle data shall be provided for Areas 2b, 2c and 2d for obstacles that penetrate the relevant obstacle data collection surface specified as follows:
  - a) Area 2b: an area extending from the ends of Area 2a in the direction of departure, with a length of 10 km and a splay of 15 per cent to each side. The Area 2b obstacle collection surface has a 1.2 per cent slope extending from the ends of Area 2a at the elevation of the runway end in the direction of departure, with a length of 10 km and a splay of 15 per cent to each side:
  - b) Area 2c: an area extending outside Area 2a and Area 2b at a distance of not more than 10 km from the boundary of Area 2a. The Area 2c obstacle collection surface has a 1.2 per cent slope extending outside Area 2a and Area 2b at a distance of not more than 10 km from the boundary of Area 2a. The initial elevation of Area 2c has the elevation of the point of Area 2a at which it commences; and
  - c) Area 2d: an area outside Areas 2a, 2b and 2c up to a distance of 45 km from the aerodrome reference point, or to an existing TMA boundary, whichever is nearest. The Area 2d obstacle collection surface has a height of 100 m above ground;

except that data need not be collected for obstacles less than a height of 3 m above ground in Area 2b and less than a height of 15 m above ground in Area 2c.

- 5.3.3.4.7 Arrangements shall be made for coordinating the provision of obstacle data for adjacent aerodromes where their respective coverage areas overlap to assure that the data for the same obstacle is correct.
- 5.3.3.4.8 For those aerodromes located near territorial boundaries, arrangements shall be made Between Malaysia and States concerned to share obstacle data.
- 5.3.3.4.9 For aerodromes regularly used by international civil aviation, obstacle data shall be provided for Area 3 for obstacles that penetrate the relevant obstacle data collection surface extending a half-metre (0.5 m) above the horizontal plane passing through the nearest point on the aerodrome movement area.
- 5.3.3.4.10 For aerodromes regularly used by international civil aviation, obstacle data shall be provided for Area 4 for all runways where precision approach Category II or III operations have been established.
- 5.3.3.4.11 Where additional obstacle data is collected to meet other aeronautical requirements, the obstacle data sets shall be expanded to include this additional data.
- 5.3.4 Aerodrome mapping data sets
- 5.3.4.1 Aerodrome mapping data sets shall contain the digital representation of aerodrome features.

Note. — Aerodrome features consist of attributes and geometries, which are characterised as points, lines or polygons. Examples include runway thresholds, taxiway guidance lines and parking stand areas.

- 5.3.4.2 Aerodrome mapping data sets shall be made available for aerodromes regularly used by international civil aviation.
- 5.3.5 Instrument flight procedure data sets
- 5.3.5.1 Instrument flight procedure data sets shall contain the digital representation of instrument flight procedures.
- 5.3.5.2 Instrument flight procedure data sets shall be made available for aerodromes regularly used by international civil aviation.



#### 5.4 Distribution services

- 5.4.1 General
- 5.4.1.1 Aeronautical information products shall be distributed to authorised users who request them.
- 5.4.1.2 AIP, AIP Amendments, AIP Supplements and AIC shall be made available by the most expeditious means.
- 5.4.1.3 Global communication networks such as the Internet shall, whenever practicable, be employed for the provision of aeronautical information products.
- 5.4.2 NOTAM distribution
- 5.4.2.1 NOTAM shall be distributed on the basis of a request.
- 5.4.2.2 NOTAM shall be prepared in conformity with the relevant provisions of the ICAO communication procedures.
- 5.4.2.3 The aeronautical fixed service (AFS) shall, whenever practicable, be employed for NOTAM distribution.
- 5.4.2.4 When a NOTAM is sent by means other than the AFS, a six-digit date-time group indicating the date and time of NOTAM origination, and the identification of the originator shall be used, preceding the text. The originating AIS provider shall select the NOTAM that are to be given international distribution.
- 5.4.2.5 International exchange of NOTAM shall take place only as mutually agreed between the international NOTAM offices concerned, and between the NOTAM offices and multinational NOTAM processing units.
- 5.4.2.6 The originating AIS provider shall, upon request, grant distribution of NOTAM series other than those distributed internationally.
- 5.4.2.7 Selective distribution lists should be used when practicable.

Note. — Guidance material relating to selective distribution lists is contained in the Aeronautical Information Services Manual (Doc 8126).

# 5.5 Pre-flight information service

- 5.5.1 For any aerodrome/heliport used for international air operations, aeronautical information relative to the route stages originating at the aerodrome/heliport shall be made available to flight operations personnel, including flight crews and services responsible for pre-flight information.
- 5.5.2 Aeronautical information provided for pre-flight planning purposes shall include information of operational significance from the elements of aeronautical information products.



Note 1. — The elements of aeronautical information products may be limited to national publications and when practicable, those of adjacent States, provided a complete library of aeronautical information is available at a central location and means of direct communications are available with that library.

Note 2. — A recapitulation of valid NOTAM of operational significance and other information of urgent character may be made available to flight crews in the form of plain-language pre-flight information bulletins (PIB). Guidance material on the preparation of PIB is contained in Doc 8126.

### 5.6 Post-flight information service

- 5.6.1 For any aerodrome/heliport used for international air operations, arrangements shall be made to receive information concerning the territory of Malaysia (Lumpur FIR and Kinabalu FIR) and operation of air navigation facilities or services noted by flight crews.
- 5.6.2 The arrangements specified in 5.6.1 shall ensure that such information is made available to the aeronautical information service (AIS) for distribution as the circumstances necessitate.
- 5.6.3 For any aerodrome/heliport used for international air operations, arrangements shall be made to receive information concerning the presence of wildlife hazards observed by flight crews.
- 5.6.4 The information about presence of wildlife hazards shall be made available to the aeronautical information service for distribution as the circumstances necessitate.

Note. — See CAD 14, Volume I, Chapter 9, Section 9.4.





# 6 Aeronautical Information Updates

#### 6.1 General specifications

Aeronautical data and aeronautical information shall be kept up to date.

# 6.2 Aeronautical information regulation and control (AIRAC)

- 6.2.1 Information concerning the following circumstances shall be distributed under the regulated system (AIRAC), i.e. basing establishment, withdrawal or significant changes upon a series of common effective dates at intervals of 28 days, including 8 November 2018:
  - a) limits (horizontal and vertical), regulations and procedures applicable to:
    - 1) flight information regions;
    - 2) control areas;
    - 3) control zones;
    - 4) advisory areas;
    - 5) air traffic services (ATS) routes;
    - permanent danger, prohibited and restricted areas (including type and periods of activity when known) and air defence identification zones (ADIZ);
    - 7) permanent areas or routes or portions thereof where the possibility of interception exists;
  - b) positions, frequencies, call signs, identifiers, known irregularities and maintenance periods of radio navigation aids, and communication and surveillance facilities;
  - c) holding and approach procedures, arrival and departure procedures, noise abatement procedures and any other pertinent ATS procedures;
  - d) transition levels, transition altitudes and minimum sector altitudes;
  - e) meteorological facilities (including broadcasts) and procedures;
  - f) runways and stopways;
  - g) taxiways and aprons;
  - h) aerodrome ground operating procedures (including low visibility procedures);
  - i) approach and runway lighting; and
  - j) aerodrome operating minima published by Malaysia.
- 6.2.2 The information notified under the AIRAC system shall not be changed further for at least another 28 days after the effective date, unless the circumstance notified is of a temporary nature and would not persist for the full period.



- 6.2.3 Information provided under the AIRAC system shall be made available by the aeronautical information service (AIS) so as to reach recipients at least 28 days in advance of the effective date.
  - Note. AIRAC information is distributed by the AIS unit at least 42 days in advance of the AIRAC effective dates with the objective of reaching recipients at least 28 days in advance of the effective date.
- 6.2.4 When information has not been submitted by the AIRAC date, a NIL notification shall be distributed not later than one cycle before the AIRAC effective date concerned.
- 6.2.5 Implementation dates other than AIRAC effective dates shall not be used for preplanned operationally significant changes requiring cartographic work and/or for updating of navigation databases.
- 6.2.6 The regulated system (AIRAC) shall be used for the provision of information relating to the establishment and withdrawal of, and premeditated significant changes in, the circumstances listed below:
  - a) position, height and lighting of navigational obstacles;
  - b) hours of service of aerodromes, facilities and services;
  - c) customs, immigration and health services;
  - d) temporary danger, prohibited and restricted areas and navigational hazards, military exercises and mass movements of aircraft; and
  - e) temporary areas or routes or portions thereof where the possibility of interception exists.
- 6.2.7 Whenever major changes are planned and where advance notice is desirable and practicable, information shall be made available by the AIS so as to reach recipients at least 56 days in advance of the effective date. This should be applied to the establishment of, and premeditated major changes in, the circumstances listed below, and other major changes if deemed necessary:
  - a) new aerodromes for international instrument flight rules (IFR) operations;
  - b) new runways for IFR operations at international aerodromes;
  - c) design and structure of the ATS route network;
  - d) design and structure of a set of terminal procedures (including change of procedure bearings due to magnetic variation change);
  - e) circumstances listed in 6.2.1 if the entire Lumpur FIR and Kinabalu FIR or any significant portion thereof is affected or if cross-border coordination is required.

Note. — Guidance material on what constitutes a major change is included in the Aeronautical Information Services Manual (Doc 8126).



# 6.3 Aeronautical information product updates

- 6.3.1 AIP updates
- 6.3.1.1 The aeronautical information publication (AIP) shall be amended or reissued at such regular intervals as may be necessary to keep it up to date.
- 6.3.1.2 Permanent changes to the AIP shall be published as AIP Amendments.
- 6.3.1.3 Temporary changes of long duration (three months or longer) and information of short duration which contains extensive text and/or graphics shall be published as AIP Supplements.
- 6.3.2 NOTAM
- 6.3.2.1 When an AIP Amendment or an AIP Supplement is published in accordance with AIRAC procedures, a Trigger NOTAM shall be originated.
  - Note. Detailed specifications concerning the Trigger NOTAM are contained in the Procedures for Air Navigation Services Aeronautical Information Management (PANS-AIM, Doc 10066).
- 6.3.2.2 A NOTAM shall be originated and issued promptly whenever the information to be distributed is of a temporary nature and of short duration, or when operationally significant permanent changes or temporary changes of long duration are made at short notice, except for extensive text and/or graphics.
- 6.3.2.3 A NOTAM shall be originated and issued concerning the following information:
  - establishment, closure or significant changes in operation of aerodrome(s) or heliport(s) or runways;
  - b) establishment, withdrawal or significant changes in operation of aeronautical services (aerodromes, AIS, ATS, communications, navigation and surveillance (CNS), meteorology (MET), search and rescue (SAR), etc.);
  - c) establishment, withdrawal or significant changes in operational capability of radio navigation and air-ground communication services. This includes: interruption or return to operation, change of frequencies, change in notified hours of service, change of identification, change of orientation (directional aids), change of location, power increase or decrease amounting to 50 per cent or more, change in broadcast schedules or contents, or irregularity or unreliability of operation of any radio navigation and air-ground communication services or limitations of relay stations including operational impact, affected service, frequency and area;
  - d) unavailability of back-up and secondary systems, having a direct operational impact;
  - e) establishment, withdrawal or significant changes to visual aids;



- f) interruption of or return to operation of major components of aerodrome lighting systems;
- g) establishment, withdrawal or significant changes to procedures for air navigation services;
- h) occurrence or correction of major defects or impediments in the manoeuvring area;
- i) changes to and limitations on availability of fuel, oil and oxygen;
- j) major changes to search and rescue facilities and services available;
- establishment, withdrawal or return to operation of hazard beacons marking obstacles to air navigation;
- changes in regulations requiring immediate action, e.g. prohibited areas for SAR action;
- m) presence of hazards which affect air navigation (including obstacles, military exercises, displays, fireworks, sky lanterns, rocket debris, races and major parachuting events outside promulgated sites);
- n) planned laser emissions, laser displays and search lights if pilots' night vision is likely to be impaired;
- o) erecting or removal of, or changes to, obstacles to air navigation in the take-off/climb, missed approach, approach areas and runway strip;
- establishment or discontinuance (including activation or deactivation) as applicable, or changes in the status of prohibited, restricted or danger areas;
- q) establishment or discontinuance of areas or routes or portions thereof where the possibility of interception exists and where the maintenance of guard on the VHF emergency frequency 121.5 MHz is required;
- r) allocation, cancellation or change of location indicators;
- s) changes in aerodrome/heliport rescue and firefighting category provided (see CAD 14, Volume I, Chapter 9, and Attachment A, Section 17);
- t) presence or removal of, or significant changes in, hazardous conditions due to snow, slush, ice, radioactive material, toxic chemicals, volcanic ash deposition or water on the movement area;
- u) outbreaks of epidemics necessitating changes in notified requirements for inoculations and quarantine measures;
- observations or forecasts of space weather phenomena, the date and time
  of their occurrence, the flight levels where provided and portions of the
  airspace which may be affected by the phenomena;



- w) an operationally significant change in volcanic activity, the location, date and time of volcanic eruptions and/or horizontal and vertical extent of volcanic ash cloud, including direction of movement, flight levels and routes or portions of routes which could be affected;
- x) release into the atmosphere of radioactive materials or toxic chemicals following a nuclear or chemical incident, the location, date and time of the incident, the flight levels and routes or portions thereof which could be affected and the direction of movement:
- y) establishment of operations of humanitarian relief missions, such as those undertaken under the auspices of the United Nations, together with procedures and/or limitations which affect air navigation; and
- z) implementation of short-term contingency measures in cases of disruption, or partial disruption, of ATS and related supporting services.

Note. — See CAD 11, 2.31 and Attachment C to that Directives.

- 6.3.2.4 The following information shall not be notified by NOTAM:
  - a) routine maintenance work on aprons and taxiways which does not affect the safe movement of aircraft;
  - runway marking work, when aircraft operations can safely be conducted on other available runways, or the equipment used can be removed when necessary;
  - c) temporary obstructions in the vicinity of aerodromes/heliports that do not affect the safe operation of aircraft;
  - d) partial failure of aerodrome/heliport lighting facilities where such failure does not directly affect aircraft operations;
  - e) partial temporary failure of air-ground communications when suitable alternative frequencies are known to be available and are operative;
  - f) the lack of apron marshalling services and road traffic control;
  - g) the unserviceability of location, destination or other instruction signs on the aerodrome movement area;
  - h) parachuting when in uncontrolled airspace under VFR (see 6.3.2.3 m)), when controlled, at promulgated sites or within danger or prohibited areas;
  - i) training activities by ground units;
  - j) unavailability of back-up and secondary systems if these do not have an operational impact;
  - k) limitations to airport facilities or general services with no operational impact;
  - I) national regulations not affecting general aviation;



- m) announcement or warnings about possible/potential limitations, without any operational impact;
- n) general reminders on already published information;
- o) availability of equipment for ground units without containing information on the operational impact for airspace and facility users;
- information about laser emissions without any operational impact and fireworks below minimum flying heights;
- q) closure of movement area parts in connection with planned work locally coordinated of duration of less than one hour;
- r) closure or unavailability of, or changes in, operation of aerodrome(s)/heliport(s) outside the aerodrome(s)/heliport(s) operational hours; and
- s) other non-operational information of a similar temporary nature.

Note. — Information which relates to an aerodrome and its vicinity and does not affect its operational status may be distributed locally during pre-flight or inflight briefing or other local contact with flight crews.

## 6.3.3 Data set updates

- 6.3.3.1 Data sets shall be amended or reissued at such regular intervals as may be necessary to keep them up to date.
- 6.3.3.2 Permanent changes and temporary changes of long duration (three months or longer) made available as digital data shall be issued in the form of a complete data set or a subset that includes only the differences from the previously issued complete data set.
- 6.3.3.3 When made available as a completely reissued data set, the differences from the previously issued complete data set should be indicated.
- 6.3.3.4 When temporary changes of short duration are made available as digital data (digital NOTAM), they shall use the same aeronautical information model as the complete data set.
- 6.3.3.5 Updates to AIP and digital data sets shall be synchronised.